RESOLUTION OF THE GOVERNING BOARD OF KERN COMMUNITY COLLEGE DISTRICT

In re:)	RESOLUTION NO.	R-02-2022
ADDDOVING THE ADODTION OF A) NEXAZ)		
APPROVING THE ADOPTION OF A	NEW)		
BOARD OF TRUSTEES AREA)		
ELECTION MAP FOLLOWING THE 2	2020)		
DECENNIAL FEDERAL CENSUS)		
)		

RECITALS

WHEREAS, Kern Community College District ("KCCD" or "District") Board of Trustees ("Board") members are currently elected in a "by-trustee area" election system; and

WHEREAS, the District's Board members are elected in even-numbered years to serve staggered four-year terms such that the next election for four of the Board's seven seats is scheduled for 2022, with the remaining board seats scheduled for election in 2024; and

WHEREAS, under Education Code section 5019.5, following each decennial federal census, and using population figures as validated by the Demographic Research Unit of the Department of Finance as a basis, the governing board of each community college district in which trustee areas have been established, and in which each trustee is elected by the residents of the area the trustee represents, must adjust the boundaries of any or all of the trustee areas of the district so that one or both of the following conditions is satisfied:

- (1) The population of each area is, as nearly as may be, the same proportion of the total population of the district as the ratio that the number of governing board members elected from the area bears to the total number of members of the governing board; or
- (2) The population of each area is, as nearly as may be, the same proportion of the total population of the district as each of the other areas; and

WHEREAS, the District hired Redistricting Partners to serve as the District's demographers to assess whether 2020 census data required the District to adjust its trustee area boundaries, and prepare draft trustee area election map plans for the Board and public's consideration, if needed based on the 2020 census data; and

WHEREAS, at the Board's September 29, 2021 Special Board meeting, the Board received a presentation from Redistricting Partners highlighting changes in the KCCD population since the 2010 Census. Redistricting Partners also informed the Board that due to population growth within KCCD's boundaries since the 2010 decennial census, under State and federal

voting rights laws, the Governing Board should redraw its trustee area boundaries to satisfy population variance standards between the most and least populated trustee areas; and

WHEREAS, the District informed its stakeholders, through publication of Board meeting agendas and a dedicated District website, of the District's intention to adopt a new trustee area election map following the 2020 decennial census; and

WHEREAS, during the December 16, 2022, January 20, 2022, and February 22, 2022 Regular Board meetings, the Board held public hearings to review and solicit input regarding the content of the draft election map plans and the established sequence of elections; and

WHEREAS, following the close of the February 22, 2022, public hearing, the Board voted to adopt the map labeled "Plan 4," attached to this Resolution as Exhibit A; and

WHEREAS, each trustee area in the trustee area election map attached to this Resolution as Exhibit A contains substantially equal population using the most recent decennial federal census data, as required by State and federal law; and

WHEREAS, the trustee areas from which KCCD Board members will be elected in November 2022 or at the next regularly scheduled governing board member election, if held on a different date, are Areas 1, 2, 3 and 5; and

WHEREAS, the trustee areas from which KCCD Board members will be elected in November 2024 or at the regularly scheduled governing board member election, if held on a different date, are Areas 4, 6, and 7; and

RESOLVED

NOW THEREFORE BE IT RESOLVED, that the Kern Community College District Board of Trustees hereby approves and adopts the new District trustee area election map, as set forth in Exhibit A; and

BE IT FURTHER RESOLVED, that the Chancellor and/or designee take all actions required by law to effect implementation of the new District trustee area election map identified in Exhibit A; and

BE IT FURTHER RESOLVED, that the Chancellor and/or designee is authorized to make technical adjustments to the trustee area boundaries that do not substantively affect the populations in the trustee areas, the eligibility of candidates, or the residence of elected officials within any trustee area if necessary to facilitate the implementation of this Resolution. The Chancellor and/or designee shall advise the Board of any such adjustments required in order to implement the new District trustee area election map identified in Exhibit A; and

BE IT FURTHER RESOLVED, that upon implementation of the new District trustee area election map and in accordance with current practice, one member of the Board shall be elected from each trustee area. A candidate for election as a member of the Board shall reside in, and be registered to vote in, the trustee area they seek to represent.

PASSED AND ADOPTED as Kern Community College District Resolution No. R-02-2022 this twenty-second day of February, 2022, by the following called vote:

AYES: 7 NOES: 0 ABSENT: 0 ABSTENSTIONS: 0

GOVERNING BOARD OF THE KERN COMMUNITY COLLEGE DISTRICT

Ву

Romeo Agbalog,

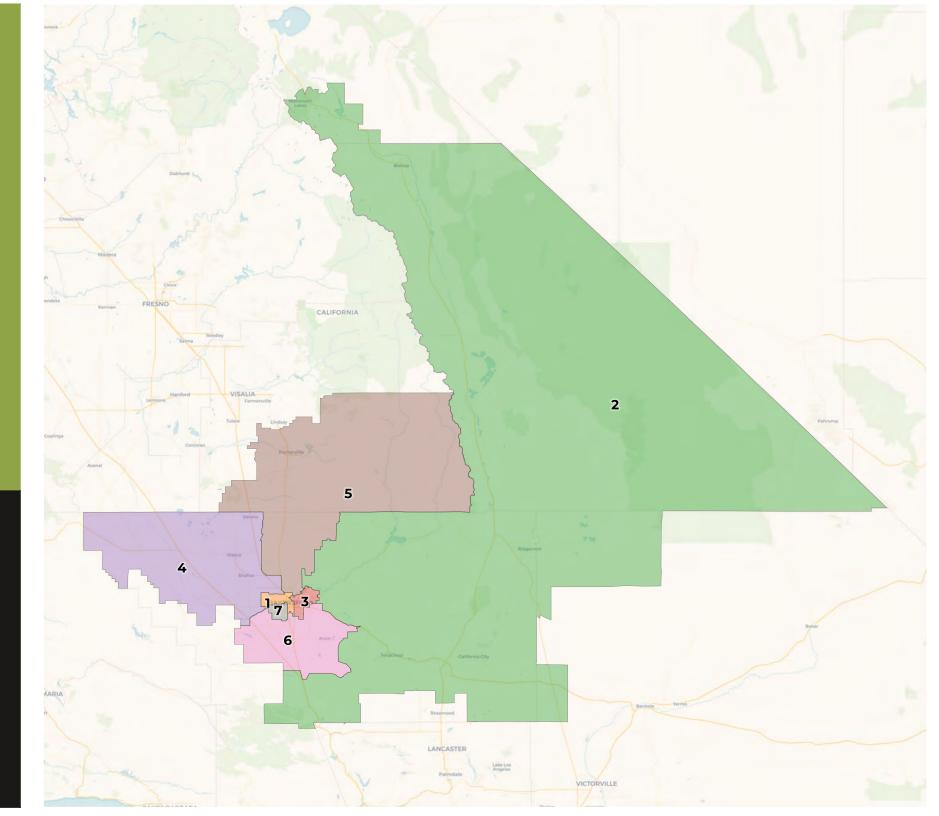
President, Board of Trustees

I certify that the Resolution is a full and correct excerpt from the Journal of the Board of Trustees of the Kern Community College District pertaining to the adoption of the Resolution at a meeting held on February 22, 2022.

Sonya Christian, Chancellor

Authorized Agent of the Board of Trustees of the Kern Community College District

Draft Plan 4





Draft Plan 4

2020 Census

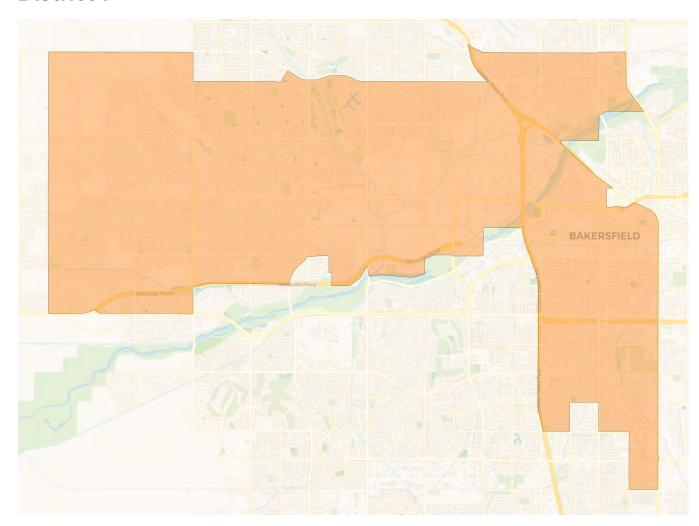
	1	2	3	4	5	6	7
Population	138,209	149,029	146,870	141,408	136,543	144,414	139,519
Deviation	-4,076	6,744	4,585	-877	-5,742	2,129	-2,766
Deviation %	-2.9%	4.7%	3.2%	-0.6%	-4.0%	1.5%	-1.9%
Other	66,817	104,199	29,121	28,004	44,114	21,245	53,656
Other %	48.3%	69.9%	19.8%	19.8%	32.3%	14.7%	38.5%
Latino	58,672	34,653	107,025	102,048	86,974	107,749	62,943
Latino %	42.5%	23.3%	72.9%	72.2%	63.7%	74.6%	45.1%
Asian	5,604	3,681	1,920	9,688	4,229	9,948	12,623
Asian %	4.1%	2.5%	1.3%	6.9%	3.1%	6.9%	9.0%
Black	7,116	6,496	8,804	1,668	1,226	5,472	10,297
Black %	5.1%	4.4%	6.0%	1.2%	0.9%	3.8%	7.4%

Citizen Votin	Citizen Voting Age Population (CVAP)											
	1	2	3	4	5	6	7					
Total CVAP	86,310	106,517	74,585	69,101	74,673	65,212	87,183					
Other CVAP	51,250	82,761	23,903	21,186	36,147	16,987	42,844					
Other CVAP %	59.4%	77.7%	32.0%	30.7%	48.4%	26.0%	49.1%					
Latino CVAP	26,554	16,392	43,394	40,792	35,413	41,159	30,081					
Latino CVAP %	30.8%	15.4%	58.2%	59.0%	47.4%	63.1%	34.5%					
Asian CVAP	3,027	2,792	1,246	4,954	2,500	3,937	6,737					
Asian CVAP %	3.5%	2.6%	1.7%	7.2%	3.3%	6.0%	7.7%					
Black CVAP	5,479	4,572	6,042	2,169	613	3,129	7,521					
Black CVAP %	6.3%	4.3%	8.1%	3.1%	0.8%	4.8%	8.6%					



Draft Plan 4

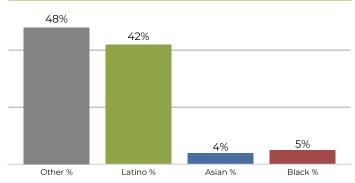
District 1

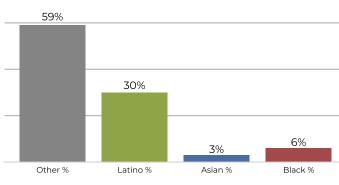


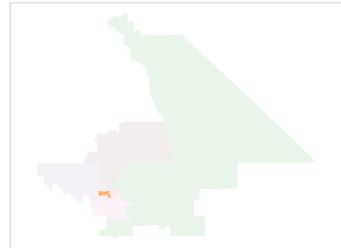
Population	Deviation	Deviation %	Other	Other %	Latino	Latino %	Asian	Asian %	Black	Black %
138,209	-4,076	-2.9%	66,817	48.3%	58,672	42.5%	5,604	4.1%	7,116	5.1%

Total CVAP	Other CVAP	Other CVAP %	Latino CVAP	Latino CVAP %	Asian CVAP	Asian CVAP %	Black CVAP	Black CVAP %
86,310	51,250	59.4%	26,554	30.8%	3,027	3.5%	5,479	6.3%

2020 Census



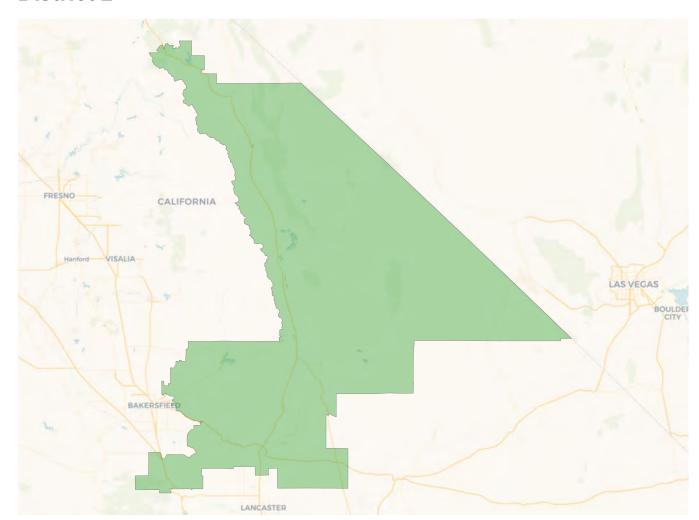






Draft Plan 4

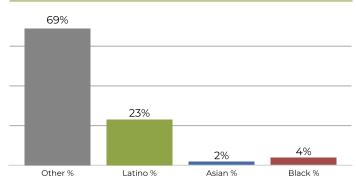
District 2

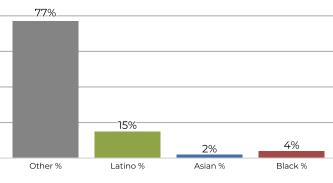


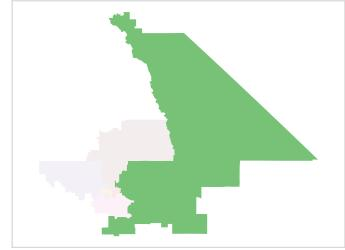
opulation	Deviation	Deviation %	Other	Other %	Latino	Latino %	Asian	Asian %	Black	Black %
149,029	6,744	4.7%	104,199	69.9%	34,653	23.3%	3,681	2.5%	6,496	4.4%

Total CVAP	Other CVAP	Other CVAP %	Latino CVAP	Latino CVAP %	Asian CVAP	Asian CVAP %	Black CVAP	Black CVAP %
106,517	82,761	77.7%	16,392	15.4%	2,792	2.6%	4,572	4.3%

2020 Census



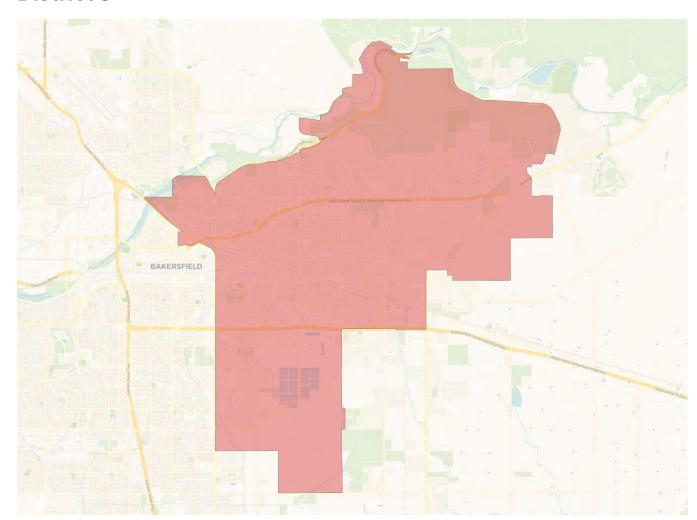






Draft Plan 4

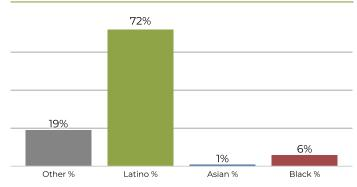
District 3

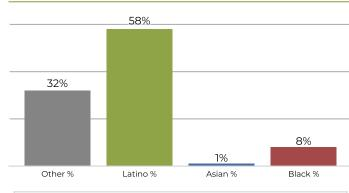


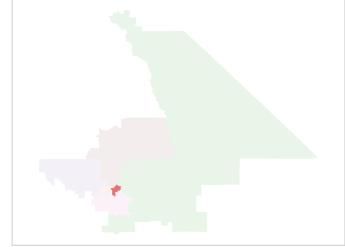
Population	Deviation	Deviation %	Other	Other %	Latino	Latino %	Asian	Asian %	Black	Black %
146,870	4,585	3.2%	29,121	19.8%	107,025	72.9%	1,920	1.3%	8,804	6.0%

Total CVAP	Other CVAP	Other CVAP %	Latino CVAP	Latino CVAP %	Asian CVAP	Asian CVAP %	Black CVAP	Black CVAP %
74,585	23,903	32.0%	43,394	58.2%	1,246	1.7%	6,042	8.1%

2020 Census



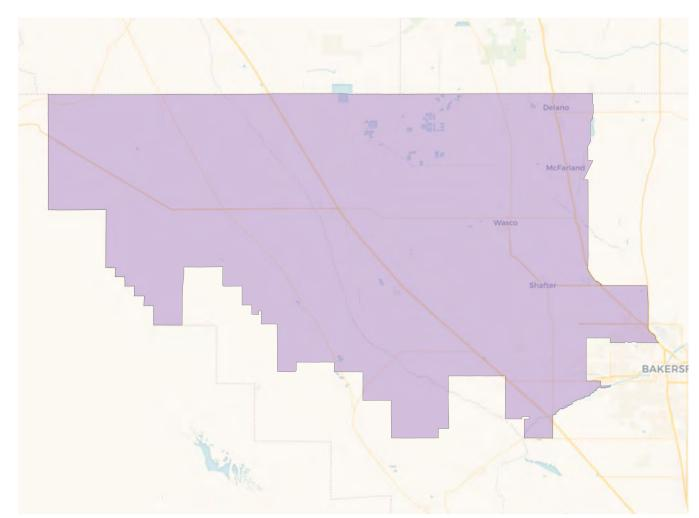






Draft Plan 4

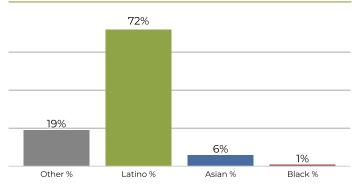
District 4

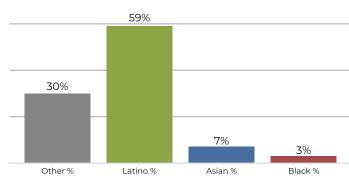


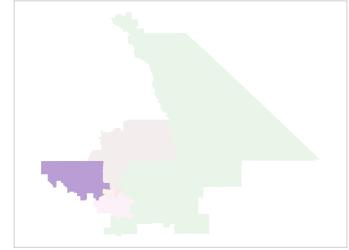
opulation	Deviation	Deviation %	Other	Other %	Latino	Latino %	Asian	Asian %	Black	Black %
141,408	-877	-0.6%	28,004	19.8%	102,048	72.2%	9,688	6.9%	1,668	1.2%

Total CVAP	Other CVAP	Other CVAP %	Latino CVAP	Latino CVAP %	Asian CVAP	Asian CVAP %	Black CVAP	Black CVAP %
69,101	21,186	30.7%	40,792	59.0%	4,954	7.2%	2,169	3.1%

2020 Census



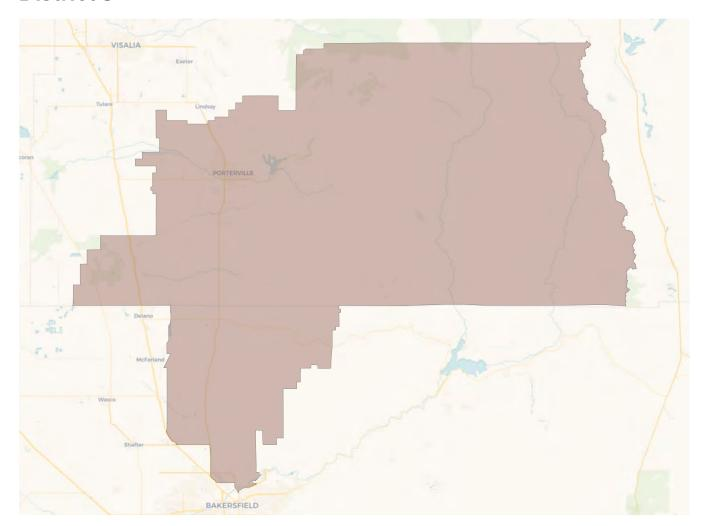






Draft Plan 4

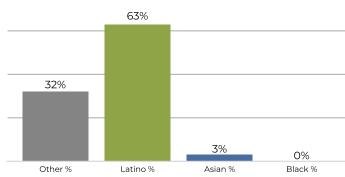
District 5

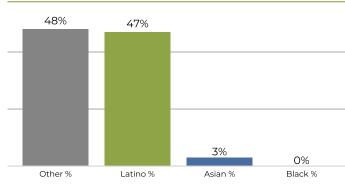


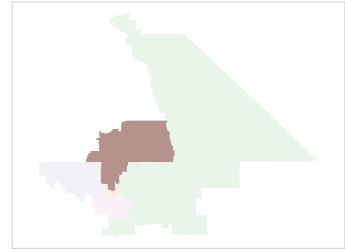
Population	Deviation	Deviation %	Other	Other %	Latino	Latino %	Asian	Asian %	Black	Black %
136,543	-5,742	-4.0%	44,114	32.3%	86,974	63.7%	4,229	3.1%	1,226	0.9%

Total CVAP	Other CVAP	Other CVAP %	Latino CVAP	Latino CVAP %	Asian CVAP	Asian CVAP %	Black CVAP	Black CVAP %
74,673	36,147	48.4%	35,413	47.4%	2,500	3.3%	613	0.8%

2020 Census



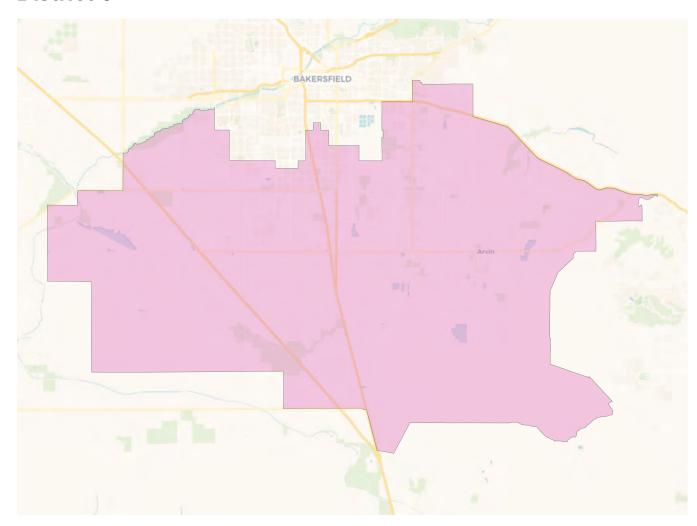






Draft Plan 4

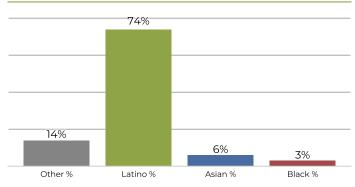
District 6

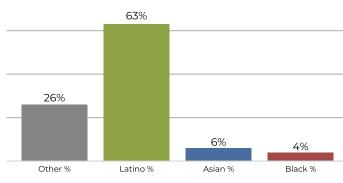


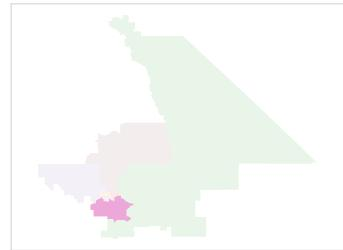
Population Deviation Deviation % Other Other % Latino Latino % Asian Asian % Black Black % 21,245 14.7% 3.8% 144,414 2,129 1.5% 107,749 74.6% 9,948 6.9% 5,472

Total CVAP	Other CVAP	Other CVAP %	Latino CVAP	Latino CVAP %	Asian CVAP	Asian CVAP %	Black CVAP	Black CVAP %
65,212	16,987	26.0%	41,159	63.1%	3,937	6.0%	3,129	4.8%

2020 Census



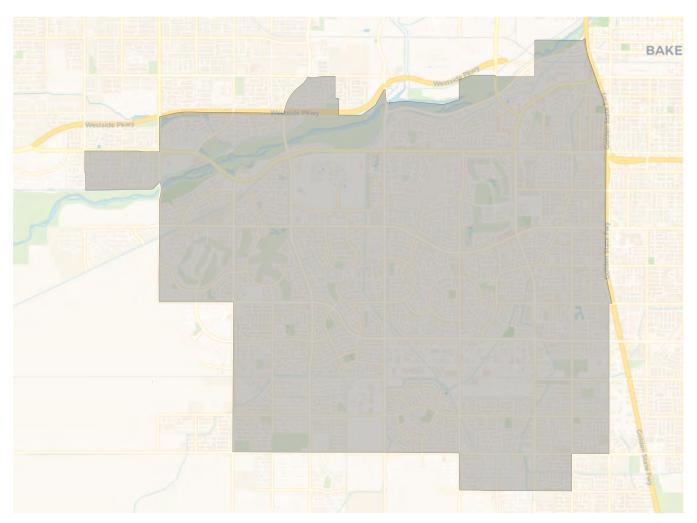






Draft Plan 4

District 7



Population	Deviation	Deviation %	Other	Other %	Latino	Latino %	Asian	Asian %	Black	Black %
139,519	-2,766	-1.9%	53,656	38.5%	62,943	45.1%	12,623	9.0%	10,297	7.4%

Total CVAP	Other CVAP	Other CVAP %	Latino CVAP	Latino CVAP %	Asian CVAP	Asian CVAP %	Black CVAP	Black CVAP %
87,183	42,844	49.1%	30,081	34.5%	6,737	7.7%	7,521	8.6%

2020 Census

